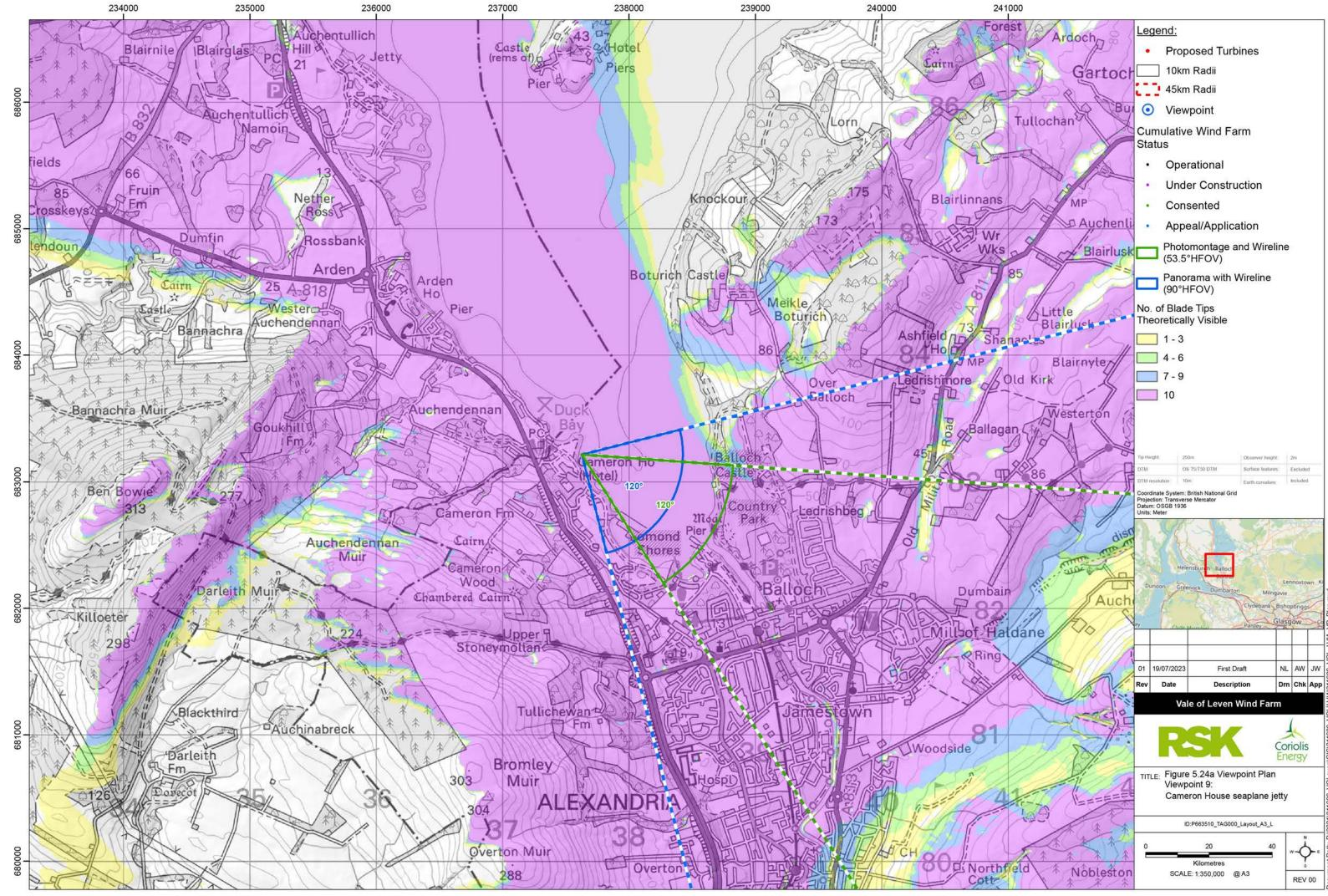
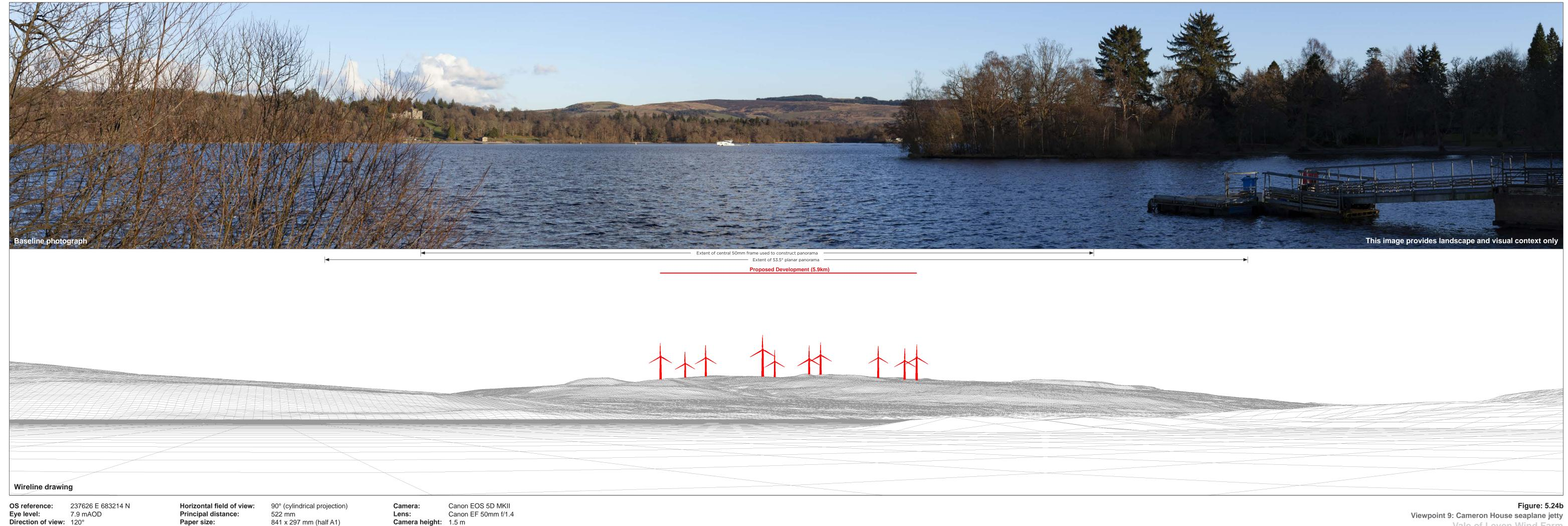


© OpenStreetMap (and) contributors, CC-BY-SA © Crown copyright and database rights (2023) Ordnance Survey 0100031673. Contains OS data © Crown copyright and database right (2023). Contains public sector information licensed under the Open Government Licence v3.0



Cumulative Wind Farms and Location Plan 1:470,000 Scale

Viewpoint Location Plan with Horizontal Field of View 1:25,000 Scale



Camera height: 1.5 m


Date and time: 08.03.2023 17:15

Correct printed image size: 820 x 130 mm

Nearest turbine: 5.85 km

Viewpoint 9: Cameron House seaplane jetty Vale of Leven Wind Farm © Crown copyright, All rights reserved (2023). Licence number 0100031673

OS reference: 237626 E 683214 N	Horizontal field of view:	53.5° (planar projection)	Camera:	Canon EOS 5D MKII	 Turk
Wireline drawing					
		FRITE			



View flat at a comfortable arm's length

Figure: 5.24c Viewpoint 9: Cameron House seaplane jetty © Crown copyright, All rights reserved (2023). Licence number 0100031673



 OS reference:
 237626 E 683214 N

 Eye level:
 7.9 mAOD

 Direction of view:
 120°

 Nearest turbine:
 5.85 km

Horizontal field of view:53.5° (planar projection)Principal distance:812.5 mmPaper size:841 x 297 mm (half A1) Principal distance:812.5 mmPaper size:841 x 297 mm (half A1)Correct printed image size:820 x 260 mm

Camera:Canon EOS 5D MKIILens:Canon EF 50mm f/1.4Camera height:1.5 mDate and time:08.03.2023 17:15

Figure: 5.24d Viewpoint 9: Cameron House seaplane jetty © Crown copyright, All rights reserved (2023). Licence number 0100031673